								PAI	RT 1 OF	2										
THE REAL PROPERTY OF THE REAL			UT	Tax F OTHER	OMBINE Rates Su TAXES Rates I	D SALE	S AND I Streami FO CER as of Ja	2 - SALES JSE TAX line Sales TAIN TRA nuary 1, 2 tions 1	RATES Tax Ru ANSACT 2023	iles IONS	T	LS = Loc CO = Co MT = Ma MA = Ad MF = Ma CT = Co HT = Hig HH = Co AT = Tr CP = Co	e Sales & U al Sales & U unty Option iss Transit T d'I Mass Tr iss tran Fixe inty Option (hways Tax unty Airpor ansportation inty Public ' oplemental \$	ise Tax Sales Tax Cax ansit Tax d Guidewa Transporta t, Highway, n Infrastruc Fransit	ition Public Tr ture		RH = Rural Hosp CZ = Botanical, C TO = Town Optio TN = City or Tow RR = Resort Com (a) Taxing entity i (b) Snyderville Ba unincorporated S mailing city and is *See instructions	ultural n Tax n Optio munity l Facilit s not ar sin Tra sin Tra genera	l, Zoo Tax on Tax 7 Tax (Includes Ad ty n incorporated cit, ansit District is loc County, uses Park	y or town ated in c City as the
	Cnty/	Code																		
	City	for	Cor	mmon Rate	s				Trans	sit and Hig	hways				Hosp	Arts & Zoo	City/Town Opt	t. In	mpacted Comm.	Combined
Location	Code	P.S.D.	ST*	LS	CO	MT	MA	MF	СТ	HT	HH	AT	СР	SM	RH	CZ	TO TN		RR CF	Sales Rate

----

# **INSTRUCTIONS:**

The combined sales rate for the various localities in this section applies to all taxable sales in the state. Other taxes and fees, such as transient room, short-term vehicle leasing, restaurant, telecommunications and municipal energy are in addition to the combined rate. Please see the following section for these rates. Refer to Publication 25 for more information on the taxability of certain transactions.

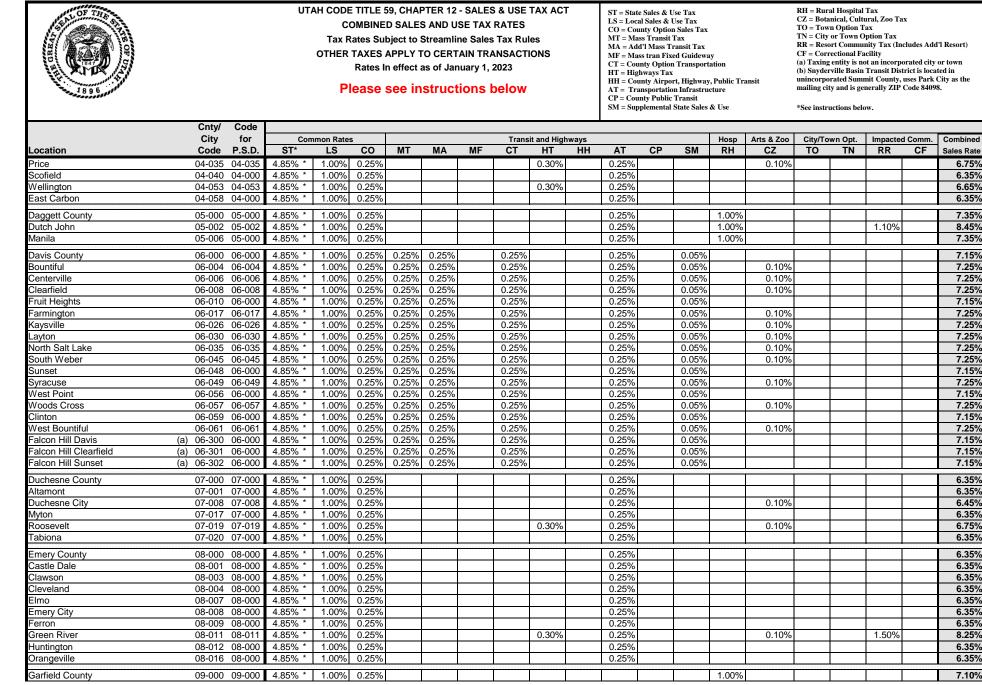
*These rate charts should not be used for sourcing sales from out-of-state sellers to locations in Utah.* Out-of-state sellers should source their sales based on the ZIP +4 of the customer's address. For more information, see https://tax.utah.gov/sales/non-nexus

\* The tax on food and food ingredients is 3.0% statewide. This includes the state rate of 1.75%, local option rate of 1.0% and county option rate of 0.25%.

For sales of residential energy, the combined rate is reduced by 2.85%.

-

								PA	RT 1 OF	2											
TRANSFERRE			UΤλ	Tax R OTHER	OMBINE Rates Su TAXES Rates I	D SALE bject to APPLY 1 n effect	S AND U Streamli FO CERT as of Jai	ISE TAX ne Sales	RATES Tax Rul NSACT 2023	les	Т	LS = Loc $CO = Co$ $MT = Mi$ $MA = Ac$ $MF = Mi$ $CT = Co$ $HT = Hi$ $HH = Co$ $AT = Tr$ $CP = Con$	ass Transit Id'l Mass T ass tran Fix unty Optio ghways Ta ounty Airpo ansportatio unty Public	Use Tax on Sales Tax Tax Tansit Tax ced Guidewa n Transport x ort, Highway on Infrastru	ay tation y, Public Tr ıcture	ansit	TO = Tow TN = City RR = Reso CF = Corr (a) Taxing (b) Snyder unincorpo mailing ci	nnical, Cult on Option T or Town C ort Commu rectional Fa gentity is no rville Basin orated Sum	ural, Zoo Ta Sax Option Tax nity Tax (In acility ot an incorp Transit Dis mit County, nerally ZIP	cludes Add orated city trict is loca uses Park	or town ated in City as the
	Cnty/	Code										1									
	City	for		nmon Rates					Trans	it and Hig	hways				Hosp	Arts & Zoo	City/To	wn Opt.	Impacte	d Comm.	Combined
Location	Code	P.S.D.	ST*	LS	CO	MT	MA	MF	СТ	HT	HH	AT	CP	SM	RH	CZ	то	TN	RR	CF	Sales Rate
Beaver County	01-000	01-000	4.85% *	1.00%	0.25%							0.25%							1		6.35%
Beaver City		01-002	4.85% *	1.00%	0.25%							0.25%			1.00%						7.35%
Milford	01-008	01-000	4.85% *	1.00%	0.25%							0.25%									6.35%
Minersville	01-009	01-000	4.85% *	1.00%	0.25%							0.25%									6.35%
Box Elder County	02-000	02-000	4.85% *	1.00%	0.25%																6.10%
Bear River	02-000		4.85% *	1.00%	0.25%								1	1		1			1		6.10%
Brigham	02-001		4.85% *	1.00%	0.25%	0.30%	0.25%														6.65%
Corinne	02-025		4.85% *	1.00%	0.25%	2.2070	0.2070					1		1	1						6.10%
Deweyville	02-032		4.85% *	1.00%	0.25%																6.10%
Elwood	02-035		4.85% *	1.00%	0.25%									1							6.10%
Fielding	02-041	02-000	4.85% *	1.00%	0.25%																6.10%
Garland	02-044	02-000	4.85% *	1.00%	0.25%																6.10%
Honeyville	02-054	02-000	4.85% *	1.00%	0.25%																6.10%
Howell	02-057	02-000	4.85% *	1.00%	0.25%																6.10%
Mantua	02-069	02-069	4.85% *	1.00%	0.25%					0.30%											6.40%
Perry	02-086	02-086	4.85% *	1.00%	0.25%	0.30%	0.25%														6.65%
Plymouth	02-090	02-000	4.85% *	1.00%	0.25%																6.10%
Portage	02-092		4.85% *	1.00%	0.25%																6.10%
Snowville	02-100		4.85% *	1.00%	0.25%												1.00%				7.10%
Tremonton	02-113		4.85% *	1.00%	0.25%																6.10%
Willard	02-120	02-120	4.85% *	1.00%	0.25%	0.30%	0.25%														6.65%
Cache County	03-000	03-000	4.85% *	1.00%	0.25%				0.25%			0.25%				0.10%					6.70%
Amalga	03-001	03-000	4.85% *	1.00%	0.25%				0.25%			0.25%				0.10%					6.70%
Clarkston	03-014		4.85% *	1.00%	0.25%				0.25%			0.25%				0.10%					6.70%
Cornish	03-017		4.85% *	1.00%	0.25%				0.25%			0.25%				0.10%					6.70%
Hyde Park	03-032		4.85% *	1.00%	0.25%	0.25%			0.25%			0.25%				0.10%					6.95%
Hyrum	03-033		4.85% *	1.00%	0.25%	0.30%			0.25%			0.25%		1		0.10%					7.00%
Lewiston	03-036	03-036	4.85% *	1.00%	0.25%	0.25%			0.25%			0.25%				0.10%					6.95%
Logan	03-038	03-038	4.85% *	1.00%	0.25%	0.30%			0.25%			0.25%				0.10%					7.00%
Mendon	03-041	03-000	4.85% *	1.00%	0.25%				0.25%			0.25%				0.10%					6.70%
Millville	03-044	03-044	4.85% *	1.00%	0.25%	0.25%			0.25%			0.25%				0.10%					6.95%
Newton	03-047	03-000	4.85% *	1.00%	0.25%				0.25%			0.25%				0.10%					6.70%
North Logan	03-049		4.85% *	1.00%	0.25%	0.30%			0.25%			0.25%				0.10%					7.00%
Paradise	03-053		4.85% *	1.00%	0.25%				0.25%			0.25%				0.10%					6.70%
Providence		03-056	4.85% *	1.00%	0.25%	0.30%			0.25%		ļ	0.25%	ļ	ļ	ļ	0.10%		ļ			7.00%
Richmond		03-059		1.00%	0.25%				0.25%	ļ	ļ	0.25%	ļ	<u> </u>	ļ	0.10%					7.00%
River Heights		03-060		1.00%	0.25%				0.25%			0.25%				0.10%					7.00%
Smithfield		03-062	4.85% *	1.00%	0.25%	0.30%			0.25%			0.25%				0.10%					7.00%
Wellsville		03-000	4.85% *	1.00%	0.25%				0.25%	ļ	ļ	0.25%	ļ		<b> </b>	0.10%					6.70%
Trenton		03-000	4.85% *	1.00%	0.25%	0.000/			0.25%			0.25%		+		0.10%					6.70%
Nibley Cooke Valley Transit		03-098	4.85% *	1.00%	0.25%				0.25%			0.25%				0.10%					7.00%
Cache Valley Transit	(a) 03-900	03-900	4.85% *	1.00%	0.25%	0.25%		L	0.25%	L	L	0.25%	I	<u> </u>	<u> </u>	0.10%	I	<u> </u>	<u> </u>	l	6.95%
Carbon County	04-000	04-000	4.85% *	1.00%	0.25%							0.25%									6.35%
Helper	04-016	04-016	4.85% *	1.00%	0.25%						1	0.25%		1	1	0.10%					6.45%





# UTAH CODE TITLE 59, CHAPTER 12 - SALES & USE TAX ACT COMBINED SALES AND USE TAX RATES Tax Rates Subject to Streamline Sales Tax Rules OTHER TAXES APPLY TO CERTAIN TRANSACTIONS

Rates In effect as of January 1, 2023

# Please see instructions below

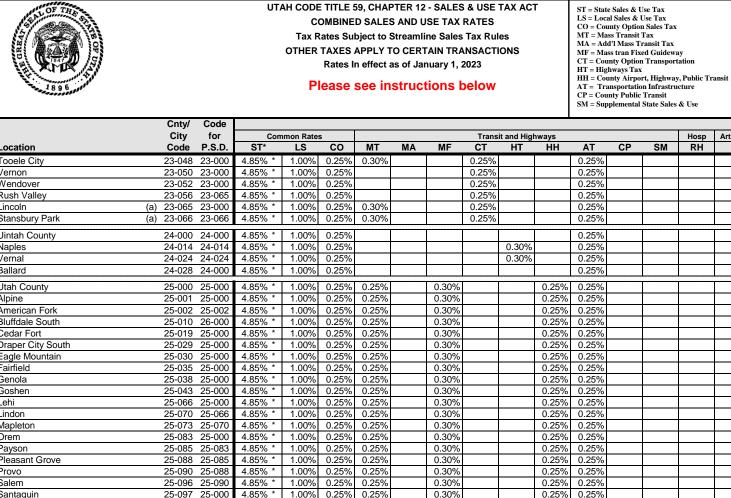
ST = State Sales & Use Tax LS = Local Sales & Use Tax CO = County Option Sales Tax MT = Mass Transit Tax MA = Add'I Mass Transit Tax MF = Mass tran Fixed Guideway CT = County Option Transportation HT = Highways Tax HH = County Airport, Highway, Public Transit AT = Transportation Infrastructure CP = County Public Transit SM = Supplemental State Sales & Use RH = Rural Hospital Tax CZ = Botanical, Cultural, Zoo Tax TO = Town Option Tax TN = City or Town Option Tax RR = Resort Community Tax (Includes Add'l Resort) CF = Correctional Facility (a) Taxing entity is not an incorporated city or town (b) Snyderville Basim Transit District is located in unincorporated Summit County, uses Park City as the mailing city and is generally ZIP Code 84098.

\*See instructions below.

Ucatalon         Code         PSL0         ST         U.S.         CO         MT         MA         MF         CT         HT         HT         CP         SM         RH         C2         To         TN         RR         CP         SM         RH         CP         SM         RH         CP         SM         RH         CP         SM         RH         CP         TN         RH         CP         SM         CP        SM         CP        SM		Cnty/	Code																			
Antmany         09-001         0.45%         1.00%         0.25%		City	for	Con	nmon Rates					Trans	it and High	nways				Hosp	Arts & Zoo	City/To	wn Opt.	Impacte	d Comm.	Combined
Boulder         09-020         4.86%         1.00%         0.25%         0         1         1.00%         1.00%         1.00%         8.10           Bruey Carryon         09-020         4.86%         1.00%         0.25%         0         1.00%         1.00	Location	Code	P.S.D.	ST*	LS C	:0	MT	MA	MF	СТ	HT	ĤH	AT	CP	SM	RH	CZ	TÔ	TN	RR	CF	Sales Rate
Boulder         09-020         4.86%         1.00%         0.25%         0         1         1.00%         1.00%         1.00%         8.10           Bruey Carryon         09-020         4.86%         1.00%         0.25%         0         1.00%         1.00	Antimony	09-001	09-000	4.85% *	1.00% 0.	25%										1.00%						7.10%
Boyes Campun         0.9-030         4.85%         1.00%         0.25%         1.00%         0.10%         1.00%         6.50%         1.00%         6.50%         1.00%         6.50%         1.00%         6.50%         1.00%         6.50%         1.00%         6.50%         1.00%         6.50%         1.00%         6.50%         6.50%         1.00%         6.50%         6.50%         1.00%         6.50%         6.50%         6.50%         6.50%         6.50%         6.50%         6.50%         6.50%         6.50%         6.50%         6.50%         6.50%         6.50%         6.50%         6.50%         6.50%         6.50%         6.50%         6.50%	Boulder	09-002	09-002	4.85% *												1.00%				1.00%		8.10%
Sealarhan         Op-000         4.85%         1.00%         0.25%         Image: Constraint of the constr	Bryce Canyon	09-003		4.85% *	1.00% 0.	25%										1.00%	0.10%			1.10%		8.30%
Hatch         09-000         0.80%         1.00%         2.5%         0         0         1.00%         0         7.10           Pandpuile         09-010         0.80%         1.00%         2.5%         0         1.00%         1.00%         0.77.10           Pandpuile         09-011         0.80%         1.00%         2.5%         0         1.00%         1.00%         8.810           Grand County         10-000         0.80%         1.00%         2.5%         0.25%         0.50%         0.50%         0.50%         0.60%         0.80%           Grand County         10-000         0.85%         1.00%         2.2%         0.25%         0.50%         0.50%         1.60%         8.88%           Grand County         11-001         4.85%         1.00%         0.25%         0.25%         0.50%         0.25%         0.50%         0.25%         0.85%         0.60%         8.88%         0.00%         0.25%         0.25%         0.05%         0.25%         0.05%         0.25%         0.05%         0.25%         0.05%         0.25%         0.05%         0.25%         0.05%         0.25%         0.05%         0.25%         0.05%         0.25%         0.05%         0.05%         0.05% <td>Cannonville</td> <td>09-004</td> <td>09-000</td> <td>4.85% *</td> <td>1.00% 0.</td> <td>25%</td> <td></td> <td></td> <td></td> <td></td> <td></td> <td></td> <td></td> <td></td> <td></td> <td>1.00%</td> <td></td> <td></td> <td></td> <td></td> <td></td> <td>7.10%</td>	Cannonville	09-004	09-000	4.85% *	1.00% 0.	25%										1.00%						7.10%
Henriquita         00:00         48.6%         1.00%         2.5%         0         0         0         1.00%         0         7.01           Tropic         09:011         09:011         48.5%         1.00%         2.5%         0         0         1.00%         2.8%         0.00%         2.8%         0.00%         2.8%         0.00%         2.8%         0.00%         2.8%         0.00%         2.8%         0.00%         2.8%         0.00%         0.2%         0.5%	Escalante	09-005	09-005	4.85% *	1.00% 0.	25%										1.00%				1.10%		8.20%
Pangutich         09-011         0.45%         1.00%         2.25%         0         0         1.00%         8.10           Cond County         10.000         4.85%         1.00%         0.25%	Hatch	09-006	09-000	4.85% *	1.00% 0.	25%										1.00%						7.10%
Tropic         09-015         0.85%         1.00%         0.25%         0         0         0.00%         0.00%         0.10%         8.10           Grand County         10-000         10-000         4.85%         1.00%         0.25%         0.25%         0.50%         0.60%         6.88           Grand County         10-000         1-00%         0.25%         0.25%         0.50%         0.10%         8.88           Maab         10-01         1-00%         0.25%         0.25%         0.50%         0.10%         1.60%         8.88           Cold City         11-000         1-00%         0.25%         0.00%         0.25%         0.01%         0.10%         0.610           Cadar City         11-001         4.85%         1.00%         0.25%         0.00%         0.10%         0.10%         6.01           Kanaraville         11-012         11-000         4.85%         1.00%         0.25%         0.00%         0.01%         0.10%         6.01           Braigonah         11-018         1.00%         0.25%         0.00%         0.00%         0.10%         0.01%         0.01%         0.01%         0.01%         0.01%         0.01%         0.01%         0.01% <td< td=""><td>Henrieville</td><td>09-008</td><td>09-000</td><td>4.85% *</td><td>1.00% 0.</td><td>25%</td><td></td><td></td><td></td><td></td><td></td><td></td><td></td><td></td><td></td><td>1.00%</td><td></td><td></td><td></td><td></td><td></td><td>7.10%</td></td<>	Henrieville	09-008	09-000	4.85% *	1.00% 0.	25%										1.00%						7.10%
Tropic         09:015         04:89%         1.00%         0.25%         0         0.25%         0.50%         0.50%         0.60%         8.88           Grand County         10:000         4.85%         1.00%         0.25%         0.25%         0.50%         0.50%         6.88           Grand Scale Valley         10:001         4.85%         1.00%         0.25%         0.25%         0.50%         0.10%         8.88           Kaala         10:011         10:05         0.25%         0.25%         0.50%         0.10%         8.88           Cedar City         11:003         14:05%         1.00%         0.25%         0.25%         0.01%         6.10         6.10           Cedar City         11:001         4.85%         1.00%         0.25%         0.01%         0.10%         6.26%           Cedar City         11:012         11:000         4.85%         1.00%         0.25%         0.01%         0.10%         6.10           Faragorah         11:012         11:000         4.85%         1.00%         0.25%         0.030%         0.01%         0.10%         6.10           Faragorah         11:012         11:000         4.85%         1.00%         0.25%         0.30% </td <td>Panguitch</td> <td>09-011</td> <td>09-011</td> <td>4.85% *</td> <td>1.00% 0.</td> <td>25%</td> <td></td> <td></td> <td></td> <td></td> <td></td> <td></td> <td></td> <td></td> <td></td> <td>1.00%</td> <td></td> <td></td> <td></td> <td>1.00%</td> <td></td> <td>8.10%</td>	Panguitch	09-011	09-011	4.85% *	1.00% 0.	25%										1.00%				1.00%		8.10%
Castle Valley         10-005         10-007         4.85%         1.00%         0.25%         0.25%         0.50%         0.50%         0.10%         1.86%         8.85           tron County         11-000         14.85%         1.00%         0.25%         0.00%         0.25%         0.00%         0.10%         0.10%         0.60%         0.10%         0.60%         0.10%         0.60%         6.10         6.		09-015	09-015	4.85% *	1.00% 0.	25%										1.00%				1.00%		8.10%
Maak         10-011         10-011         4.85%         1.00%         0.25%         0.25%         0.50%         0.10%         1.60%         8.88           iron County         11-000         14.85%         1.00%         0.25%         0         0         0.50%         0.10%         0         6.00           Gada City         11-000         14.85%         1.00%         0.25%         0         0         0         0.10%         0         6.00           Kanaraville         11-101         1.485%         1.00%         0.25%         0         0         0         0         0.10%         0         6.00           Paragonah         11-011         1.000         4.85%         1.00%         0.25%         0         0.00%         0         0.10%         0.600           Paragonah         11-011         1.004         4.85%         1.00%         0.25%         0         0.00%         0         0.00%         0         0.00%         0         0.00%         0         0.00%         0         0.00%         0         0.00%         0         0.00%         0         0.00%         0         0.00%         0         0.00%         0.00%         0         0.00%         0.	Grand County	10-000	10-000	4.85% *	1.00% 0.	25%							0.25%			0.50%						6.85%
inc County       11000       14.85%       1.00%       0.25%       0       0       0.10%       0       620         Cedar City       11003       11003       4.85%       1.00%       0.25%       0       0       0.10%       0       620         Brach       11005       11000       4.85%       1.00%       0.25%       0       0       0       0       610         Kanarzwile       11.012       11000       4.85%       1.00%       0.25%       0       0       0       0       0       610         Paragonah       11.101       11.000       4.85%       1.00%       0.25%       0       0       0       0.00%       0       0.00%       0       0.00%       0.00%       0.00%       0.00%       8.00       6.01         Juab County       12.000       1.20%       0.25%       0       0.30%       0       0.00%	Castle Valley	10-005	10-000	4.85% *	1.00% 0.	25%							0.25%			0.50%						6.85%
Cedar (Dy         11-003         11-004         0.25%         I	Moab	10-011	10-011	4.85% *	1.00% 0.	25%					0.30%		0.25%			0.50%	0.10%			1.60%		8.85%
Cedar (Dy         11-003         11-004         0.25%         I	Iron County	11-000	11-000	4.85% *	1.00% 0.	25%																6.10%
Kanarawile         11-012         11-000         4.85%         1.00%         0.25%         Image of the second sec		11-003	11-003	4.85% *	1.00% 0.	25%											0.10%					6.20%
Paragonah       11-018       11-000       458%       1,00%       0.25%       0       <	Enoch	11-005	11-000	4.85% *	1.00% 0.	25%																6.10%
Parowan       11-019       1.000/       0.25%       0       0.30%       0       0       0       0       0       0       0.10%       1.00%       0.810         Juab County       12-000       4.85%       1.00%       0.25%       0       0.30%       0       0       0.10%       1.60%       0.810         Juab County       12-000       4.85%       1.00%       0.25%       0       0       0       0       0       0.10%       0       0.610         Evreka       12-004       4.85%       1.00%       0.25%       0       0       0       0       0       0.610         Mona       12-024       12-024       4.85%       1.00%       0.25%       0       0.30%       0       0       0.10%       0       6.20         Nephi       12-026       4.85%       1.00%       0.25%       0.25%       0       0.30%       0       0       0.10%       0       6.20         Santaguin South       12-030       4.85%       1.00%       0.25%       0.25%       0       0.30%       0       0.10%       0.25%       0.25%       0       0.00%       0.10%       0.10%       0.10%       0.10%       0.1	Kanarraville	11-012	11-000	4.85% *	1.00% 0.	25%																6.10%
Parowan       11-019       11-000       4.85%       1.00%       0.25%       0.30%       0       0       0       0.10%       1.60%       6.810         Brian Head       11-028       1+028       4.85%       1.00%       0.25%       0.30%       0       0.10%       1.60%       810         Luab County       12-000       4.85%       1.00%       0.25%       0       0       0       0       0       0.10%       0       6.10         Evreka       12-004       4.85%       1.00%       0.25%       0       0       0       0       0       0       0       0.10%       0       0.610         Mona       12-024       12-024       4.85%       1.00%       0.25%       0       0.30%       0       0       0.10%       0       6.20         Nephi       12-026       12-026       4.85%       1.00%       0.25%       0.20%       0       0.01%       0       0.50       6.20         Santaguin South       12-030       12-000       4.85%       1.00%       0.25%       0.25%       0.03%       0       0.10%       0.10%       0.10%       0.10%       0.10%       0.10%       0.10%       0.10% <td< td=""><td>Paragonah</td><td>11-018</td><td>11-000</td><td>4.85% *</td><td>1.00% 0.</td><td>25%</td><td></td><td></td><td></td><td></td><td></td><td></td><td></td><td></td><td></td><td></td><td></td><td></td><td></td><td></td><td></td><td>6.10%</td></td<>	Paragonah	11-018	11-000	4.85% *	1.00% 0.	25%																6.10%
Juba County       12:000       12:000       4.85% *       1.00%       0.25%       0	0	11-019	11-000	4.85% *	1.00% 0.	25%																6.10%
Euroka         12-009         12-000         4.85%         1.00%         0.25%         0         0         0         0         0         0         0.610           Levan         12-024         4.85%         1.00%         0.25%         0         0.00%         0         0.00%         0.610           Mona         12-024         12-024         4.85%         1.00%         0.25%         0.30%         0         0.10%         0         6.620           Nephi         12-024         12-026         4.85%         1.00%         0.25%         0.30%         0         0.10%         0         6.620           Santaquin South         12-050         4.85%         1.00%         0.25%         0.30%         0         0.10%         0         6.55           Santaquin South         12-050         4.85%         1.00%         0.25%         0         0         0.10%         0         6.45           Kane County         13-000         4.85%         1.00%         0.25%         0         1.00%         0         7.10           Glendale         13-004         13-004         4.85%         1.00%         0.25%         0         1.00%         0         7.10 <tr< td=""><td></td><td>11-028</td><td>11-028</td><td>4.85% *</td><td>1.00% 0.</td><td>25%</td><td></td><td></td><td></td><td></td><td>0.30%</td><td></td><td></td><td></td><td></td><td></td><td>0.10%</td><td></td><td></td><td>1.60%</td><td></td><td>8.10%</td></tr<>		11-028	11-028	4.85% *	1.00% 0.	25%					0.30%						0.10%			1.60%		8.10%
Euroka         12-009         12-000         4.85%         1.00%         0.25%         0         0         0         0         0         0         0.610           Levan         12-024         4.85%         1.00%         0.25%         0         0.00%         0         0.00%         0.610           Mona         12-024         12-024         4.85%         1.00%         0.25%         0.30%         0         0.10%         0         6.620           Nephi         12-024         12-026         4.85%         1.00%         0.25%         0.30%         0         0.10%         0         6.620           Santaquin South         12-050         4.85%         1.00%         0.25%         0.30%         0         0.10%         0         6.55           Santaquin South         12-050         4.85%         1.00%         0.25%         0         0         0.10%         0         6.45           Kane County         13-000         4.85%         1.00%         0.25%         0         1.00%         0         7.10           Glendale         13-004         13-004         4.85%         1.00%         0.25%         0         1.00%         0         7.10 <tr< td=""><td>Juab County</td><td>12-000</td><td>12-000</td><td>4.85% *</td><td>1.00% 0.</td><td>25%</td><td></td><td></td><td></td><td></td><td></td><td></td><td></td><td></td><td></td><td></td><td></td><td></td><td></td><td></td><td></td><td>6.10%</td></tr<>	Juab County	12-000	12-000	4.85% *	1.00% 0.	25%																6.10%
Levan       12-019       12-002       4.85% *       1.00%       0.25%             6.10         Mona       12-024       12-024       4.85% *       1.00%       0.25%          0.10%         6.20         Nephi       12-026       12-026       4.85% *       1.00%       0.25%        0.30%         0.10%         6.20         Rocky Ridge Town       12-030       14.85% *       1.00%       0.25%          0.10%         6.10         Santaquin South       12-050       4.85% *       1.00%       0.25%          0.10%         6.45         Kane County       13-000       4.85% *       1.00%       0.25%          1.00%         7.10         Kanab       13-001       13-000       4.85% *       1.00%       0.25%          1.00%        1.00%        8.10         Big Water       13-001       13-000       4.85% *       1.00%       0.25%	· · ·																					6.10%
Nephi       12-026       12-026       4.85% *       1.00%       0.25%       0       0.30%       0       0       0.10%       0       0.650         Rocky Ridge Town       12-030       12-030       4.85% *       1.00%       0.25%       0.25%       0.25%       0.25%       0.010%       0       0.10%       0       6.40         Santaquin South       12-050       4.85% *       1.00%       0.25%       0.25%       0.010%       0.010%       0.010%       0.64         Kane County       13-000       4.85% *       1.00%       0.25%       0       0       1.00%       0       0.710         Alton       13-001       13-000       4.85% *       1.00%       0.25%       0       0       1.00%       0       0       7.10         Kanab       13-004       4.85% *       1.00%       0.25%       0       0       1.00%       0.10%       1.00%       8.20         Orderville       13-007       4.85% *       1.00%       0.25%       0       0.25%       0       0.25%       0       0.05%       0       0.25%       7.10         Big Water       13-007       4.85% *       1.00%       0.25%       0       0.25%	Levan	12-019	12-000	4.85% *	1.00% 0.	25%																6.10%
Rocky Ridge Town         12-030         <	Mona	12-024	12-024	4.85% *	1.00% 0.	25%											0.10%					6.20%
Santaquin South       12-050       12-050       4.85% *       1.00%       0.25%       0.25%       0.10%       0.10%       0.10%       0.10%       0.10%       0.4645         Kane County       13-000       13-000       4.85% *       1.00%       0.25%       0.25%       0.10%       <	Nephi	12-026	12-026	4.85% *	1.00% 0.	25%					0.30%						0.10%					6.50%
Kane County       13-000       13-000       4.85% *       1.00%       0.25%       1.00%       1.00%       1.00%       7.10         Alton       13-001       13-000       4.85% *       1.00%       0.25%       1.00%       1.00%       1.00%       1.00%       7.10         Glendale       13-002       13-000       4.85% *       1.00%       0.25%       1.00%       1.00%       1.00%       1.00%       7.10         Glendale       13-001       13-004       4.85% *       1.00%       0.25%       1.00%       1.00%       0.10%       8.20%         Orderville       13-007       4.85% *       1.00%       0.25%       1.00%       1.00%       1.00%       8.10%         Big Water       13-010       13-000       4.85% *       1.00%       0.25%       1.00%       1.00%       1.00%       8.635         Delta       14-010       14-000       4.85% *       1.00%       0.25% <td>Rocky Ridge Town</td> <td>12-030</td> <td>12-000</td> <td>4.85% *</td> <td>1.00% 0.</td> <td>25%</td> <td></td> <td>6.10%</td>	Rocky Ridge Town	12-030	12-000	4.85% *	1.00% 0.	25%																6.10%
Alton       13-001       13-000       4.85% *       1.00%       0.25%       0       0       1.00%       0       0       7.10         Glendale       13-002       13-004       4.85% *       1.00%       0.25%       0       0       1.00%       0       0       7.10         Kanab       13-004       13-004       4.85% *       1.00%       0.25%       0       0.10%       1.00%       1.00%       8.20         Orderville       13-001       13-000       4.85% *       1.00%       0.25%       0       1.00%       1.00%       1.00%       8.20         Orderville       13-010       13-000       4.85% *       1.00%       0.25%       0       1.00%       1.00%       8.10         Big Water       13-010       4.85% *       1.00%       0.25%       <	Santaquin South	12-050	12-050	4.85% *	1.00% 0.	25%	0.25%										0.10%					6.45%
Alton       13-001       13-000       4.85% *       1.00%       0.25%       0       0       1.00%       0       0       7.10         Glendale       13-002       13-004       4.85% *       1.00%       0.25%       0       0       1.00%       0       0       7.10         Kanab       13-004       13-004       4.85% *       1.00%       0.25%       0       0.10%       1.00%       1.00%       8.20         Orderville       13-001       13-000       4.85% *       1.00%       0.25%       0       1.00%       1.00%       1.00%       8.20         Orderville       13-010       13-000       4.85% *       1.00%       0.25%       0       1.00%       1.00%       8.10         Big Water       13-010       4.85% *       1.00%       0.25%       <	Kane County	13-000	13-000	4.85% *	1.00% 0.	25%										1.00%				1		7.10%
Glendale       13-002       13-004       4.85%*       1.00%       0.25%       Image: constraint of the second sec	· · · ·										-											7.10%
Kanab       13-004       13-004       13-007       13-007       14.85% *       1.00%       0.25%       1.00%       1.00%       1.00%       1.00%       8.20         Orderville       13-007       13-007       13-007       4.85% *       1.00%       0.25%       1.00%       1.00%       1.00%       8.10         Big Water       13-010       13-000       4.85% *       1.00%       0.25%       1.00%       1.00%       1.00%       1.00%       8.10         Milard County       14-000       4.85% *       1.00%       0.25%																						7.10%
Orderville       13-007       13-007       4.85% *       1.00%       0.25%       0       0       1.00%       0       1.00%       0       8.10         Big Water       13-010       13-000       4.85% *       1.00%       0.25%       0       0       0.00%       0       0       7.10         Millard County       14-000       14-000       4.85% *       1.00%       0.25%       0       0.25%       0       0.25%       0       0       6.35         Delta       14-010       14-000       4.85% *       1.00%       0.25%       0       0.25%       0       0       0.010%       0       6.35         Fillmore       14-014       14-014       4.85% *       1.00%       0.25%       0       0.25%       0       0.025%       0       0       0.635         Hinckley       14-023       14-000       4.85% *       1.00%       0.25%       0       0.25%       0       0       0.25%       0       0       0.635         Holden       14-026       14-000       4.85% *       1.00%       0.25%       0       0.25%       0       0       0.25%       0       0       0.635         Leamington																	0.10%			1.00%		8.20%
Big Water       13-010       13-000       4.85%*       1.00%       0.25%       0       0.25%       1.00%       0.00%       0       0       0.635         Millard County       14-000       14-000       4.85%*       1.00%       0.25%       0       0.25%       0       0.25%       0       0.25%       0       0.25%       0       0.25%       0       0.25%       0       0.25%       0       0.25%       0       0.25%       0       0       0.35       0       0.25%       0       0       0.35%       0       0       0.35%       0       0       0.35%       0       0       0.35%       0       0       0.25%       0       0       0.25%       0       0       0.35%       0       0       0.25%       0       0       0.25%       0       0       0.25%       0       0       0.25%       0       0       0.25%       0       0       0.25%       0       0       0.25%       0       0       0.25%       0       0       0.25%       0       0       0.25%       0       0       0.25%       0       0       0.25%       0       0       0.25%       0       0       0.25%       0																						8.10%
Delta       14-010       14.85% *       1.00%       0.25%       0.25%       0.10%       635         Fillmore       14-014       14.85% *       1.00%       0.25%       0.25%       0.10%       645         Hinckley       14-023       14-000       4.85% *       1.00%       0.25%       0.25%       0.25%       0.25%       0.25%       0.25%       0.25%       6.35         Holden       14-024       14-000       4.85% *       1.00%       0.25% <td></td> <td>7.10%</td>																						7.10%
Delta       14-010       14.85% *       1.00%       0.25%       0.25%       0.10%       635         Fillmore       14-014       14.85% *       1.00%       0.25%       0.25%       0.10%       645         Hinckley       14-023       14-000       4.85% *       1.00%       0.25%       0.25%       0.25%       0.25%       0.25%       0.25%       0.25%       6.35         Holden       14-024       14-000       4.85% *       1.00%       0.25% <td>Millard County</td> <td>14-000</td> <td>14-000</td> <td>4.85% *</td> <td>1.00% 0.</td> <td>25%</td> <td></td> <td></td> <td></td> <td></td> <td></td> <td></td> <td>0.25%</td> <td></td> <td></td> <td></td> <td></td> <td></td> <td></td> <td></td> <td></td> <td>6.35%</td>	Millard County	14-000	14-000	4.85% *	1.00% 0.	25%							0.25%									6.35%
Fillmore       14-014       14.85% *       1.00%       0.25%		14-010	14-000																			6.35%
Hinckley       14-023       14-000       4.85% *       1.00%       0.25%       0       0.25%       0       0.25%       0       0.25%       0       0.25%       0       0.25%       0       0.25%       0       0.25%       0       0.25%       0       0.25%       0       0.25%       0       0.25%       0       0.25%       0       0.25%       0       0       0.35       0.35       0.35%       0       0       0.35%       0       0       0.35%       0       0       0.35%       0       0       0.35%       0       0       0.35%       0       0       0.35%       0       0       0.35%       0       0       0.35%       0       0       0.35%       0       0       0.35%       0       0       0.35%       0       0       0       0.35%       0       0       0       0.35%       0																	0.10%					6.45%
Holden       14-024       14-000       4.85% *       1.00%       0.25%																						6.35%
Kanosh       14-026       14.000       4.85% *       1.00%       0.25%       0       0.25%       0       0       0.35       6.35         Leamington       14-028       14-000       4.85% *       1.00%       0.25%       0       0.25%       0       0       0       6.35         Lynndyl       14-030       14-000       4.85% *       1.00%       0.25%       0       0.25%       0       0       0       6.35         Meadow       14-034       14-000       4.85% *       1.00%       0.25%       0       0       0.25%       0       0       0       6.35         Oak City       14-037       14-000       4.85% *       1.00%       0.25%       0       0       0.25%       0       0       0       6.35									1											1		6.35%
Learnington       14-028       14-000       4.85% *       1.00%       0.25%       0       0.25%       0       0       0.35       6.35         Lynndyl       14-030       14-000       4.85% *       1.00%       0.25%       0       0.25%       0       0       0.635         Meadow       14-034       14-000       4.85% *       1.00%       0.25%       0       0.25%       0       0       0       6.35         Oak City       14-037       14-000       4.85% *       1.00%       0.25%       0       0.25%       0       0       0       6.35									1											1		6.35%
Lynndy       14-030       14.00       4.85% *       1.00%       0.25%       0       0.25%       0       0.25%       0       0.25%       0       0.25%       0       0       6.35         Meadow       14-034       14-000       4.85% *       1.00%       0.25%       0       0.25%       0       0       0       6.35         Oak City       14-037       14-000       4.85% *       1.00%       0.25%       0       0       0.25%       0       0       0       6.35																				1		6.35%
Meadow         14-034         14-000         4.85% *         1.00%         0.25%									1											1		6.35%
Oak City       14-037       14-000       4.85% *       1.00%       0.25%									1											1		6.35%
									1											1		6.35%
	Scipio	14-040	14-000	4.85% *					1				0.25%									6.35%

THE PART OF THE PA	Cabul	Code	UT	Tax F OTHER	OMBINE Rates Su TAXES Rates I	D SALES bject to APPLY 1 n effect	PTER 12 S AND U Streamlin TO CERT as of Jan	SE TAX ne Sales AIN TRA nuary 1, 2	RATES Tax Rul NSACTI 2023	les	Г	LS = Loc $CO = Con$ $MT = Ma$ $MA = Ad$ $MF = Ma$ $CT = Con$ $HT = Hig$ $HH = Con$ $AT = Tr$ $CP = Con$	te Sales & U al Sales & U unty Option ass Transit' Id'l Mass Tri ss tran Fix unty Option ghways Tax unty Airpo ansportation inty Public oplemental	Use Tax n Sales Tax Fax ransit Tax ed Guidewa n Transport rt, Highway n Infrastru Transit	ay tation y, Public Tr cture	ansit	CZ = Bot TO = Tow TN = City RR = Res CF = Cor (a) Taxing (b) Snyde unincorp mailing ci	vn Option T 7 or Town O ort Commu rectional Fa g entity is no rville Basin orated Sumu	ural, Zoo Ta Sax Option Tax nity Tax (In acility ot an incorp Transit Dis mit County, nerally ZIP	cludes Add orated city trict is loca uses Park (	or town ted in City as the
	Cnty/ City	Code for	C	nmon Rate					Tranc	it and High					Hosp	Arts & Zoo	City/T	own Opt.	Impacto	d Comm.	Combined
Location	Code	P.S.D.	ST*	LS	° CO	МТ	MA	MF	CT	HT	HH	AT	СР	SM	RH	CZ	TO	TN	RR	CF	Sales Rate
Morgan County	15-000	15-000	4.85% *	1.00%	0.25%									•		0.10%		1			6.20%
Morgan City	15-007	15-007	4.85% *	1.00%	0.25%					0.25%						0.10%					6.45%
										0.2070						0.1070		1			
Piute County	16-000	16-000	4.85% *	1.00%	0.25%							-									6.10%
Circleville	16-003	16-000	4.85% *	1.00%	0.25%							+									6.10%
Junction	16-005	16-000	4.85% *	1.00%	0.25%							+									6.10%
Kingston Manyovalo	<u>16-006</u> 16-007	16-000 16-000	4.85% * 4.85% *	1.00%	0.25%																6.10% 6.10%
Marysvale	16-007			1.00%																	0.10%
Rich County	17-000	17-000	4.85% *	1.00%	0.25%							0.25%									6.35%
Garden City	17-001	17-001	4.85% *	1.00%	0.25%							0.25%							1.60%		7.95%
Laketown	17-002		4.85% *	1.00%	0.25%							0.25%									6.35%
Randolph	17-005	17-000	4.85% *	1.00%	0.25%							0.25%									6.35%
Woodruff	17-010	17-000	4.85% *	1.00%	0.25%							0.25%									6.35%
Salt Lake County	18-000	18-000	4.85% *	1.00%	0.25%	0.30%	0.25%		0.25%			0.25%				0.10%					7.25%
Alta	18-003	18-003	4.85% *	1.00%	0.25%	0.30%	0.25%		0.25%			0.25%				0.10%			1.50%		8.75%
Brighton	18-010		4.85% *	1.00%	0.25%	0.30%	0.25%		0.25%			0.25%				0.10%			1.10%		8.35%
Bluffdale	18-019	18-000	4.85% *	1.00%	0.25%	0.30%	0.25%		0.25%			0.25%			1	0.10%		1			7.25%
Cottonwood Heights	18-020	18-000	4.85% *	1.00%	0.25%	0.30%	0.25%		0.25%			0.25%				0.10%					7.25%
Draper	18-039	18-000	4.85% *	1.00%	0.25%	0.30%	0.25%		0.25%			0.25%				0.10%		1			7.25%
Herriman	18-060	18-000	4.85% *	1.00%	0.25%	0.30%	0.25%		0.25%			0.25%				0.10%					7.25%
Holladay	18-065	18-000	4.85% *	1.00%	0.25%	0.30%	0.25%		0.25%			0.25%				0.10%					7.25%
Midvale	18-093	18-000	4.85% *	1.00%	0.25%	0.30%	0.25%	_	0.25%			0.25%				0.10%					7.25%
Millcreek	18-094	18-000	4.85% *	1.00%	0.25%	0.30%	0.25%	_	0.25%			0.25%				0.10%					7.25%
Murray	18-096	18-096	4.85% *	1.00%	0.25%	0.30%	0.25%		0.25%			0.25%				0.10%		0.20%			7.45%
Riverton	18-118	18-000	4.85% *	1.00%	0.25%	0.30%	0.25%		0.25%			0.25%				0.10%					7.25%
Salt Lake City	18-122	18-122	4.85% *	1.00%	0.25%	0.30%	0.25%		0.25%			0.25%				0.10%				0.50%	7.75%
Sandy	18-131	18-000	4.85% *	1.00%	0.25%	0.30%	0.25%		0.25%			0.25%				0.10%					7.25%
South Jordan	18-138	18-000	4.85% *	1.00%	0.25%	0.30%	0.25%		0.25%			0.25%				0.10%					7.25%
South Salt Lake	18-139	18-139	4.85% *	1.00%	0.25%	0.30%	0.25%		0.25%			0.25%				0.10%		0.20%			7.45%
Taylorsville	18-142	18-000	4.85% *	1.00%	0.25%	0.30%	0.25%		0.25%			0.25%				0.10%					7.25%
West Jordan	18-155	18-000	4.85% *	1.00%	0.25%	0.30%	0.25%		0.25%			0.25%				0.10%		ļ			7.25%
West Valley City	18-167	18-000	4.85% *	1.00%	0.25%	0.30%	0.25%		0.25%			0.25%				0.10%					7.25%
Utah Data Center SL Co	18-300	18-000	4.85% *	1.00%	0.25%	0.30%	0.25%		0.25%			0.25%				0.10%		I			7.25%
Copperton Township	18-401	18-000	4.85% *	1.00%	0.25%	0.30%	0.25%		0.25%			0.25%				0.10%		<b> </b>	<u> </u>		7.25%
Emigration Canyon Township	18-402	18-000	4.85% *	1.00%	0.25%	0.30%	0.25%		0.25%			0.25%				0.10%		<b> </b>	<u> </u>		7.25%
Kearns Township	18-403	18-000	4.85% * 4.85% *	1.00%	0.25%	0.30%	0.25%		0.25%			0.25%				0.10%			<u> </u>		7.25% 7.25%
Magna Township	18-404	18-000				0.30%	0.25%		0.25%							0.10%					7.25%
White City Township		18-000							0.25%			0.25%				0.10%				0.50%	7.25%
Inland Port Salt Lake City	(a) 18-501		4.85% *	1.00%	0.25%				0.25%			0.25%				0.10%				0.50%	7.75%
Inland Port West Valley City Inland Port Magna	(a) 18-502 (a) 18-503		4.85% * 4.85% *	1.00%	0.25%	0.30%	0.25%		0.25%			0.25%				0.10%					7.25%
nland Port Magna	(a) 18-503 (a) 18-504		4.85% *		0.25%	0.30%	0.25%		0.25%			0.25%				0.10%					7.25%
SLC Convention Hotel	(a) 18-504 (a) 18-601	000	4.85% *	1.00%	0.25%		0.25%		0.25%			0.25%				0.10%				0.50%	7.25%
						0.30%	0.20%		0.23%							0.10%		1	I	0.00%	
San Juan County		19-000	4.85% *	1.00%	0.25%							0.25%									6.35%
Blanding	19-002	19-002	4.85% *	1.00%	0.25%					0.30%		0.25%				0.10%					6.75%

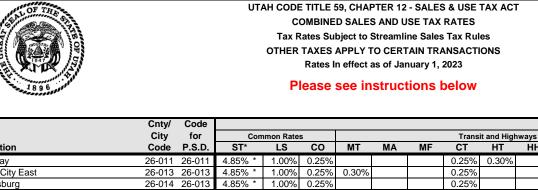
THE REPORT	Cnty/	Code	UT.	Tax Rates S OTHER TAXE Rate	NED SALES Subject to S	AND U Streamlin O CERT s of Jar	SE TAX ne Sales AIN TRA nuary 1, 2	RATES Tax Rul NSACTI 2023	les	r	LS = Loc $CO = Con$ $MT = Ma$ $MA = Ad$ $MF = Ma$ $CT = Con$ $HT = Hig$ $HH = Con$ $AT = Tr$ $CP = Con$	e Sales & U: al Sales & U unty Option iss Transit T d'I Mass Tra- siss tran Fixe inty Option hways Tax unty Airpor- ansportation inty Public T oplemental S	ise Tax Sales Tax Cax ansit Tax d Guidewa Transport t, Highway n Infrastru Fransit	ation , Public Tr cture		TO = Tow TN = City RR = Reso CF = Corr (a) Taxing (b) Snyder unincorpo mailing cit	nical, Culta n Option T or Town O ort Commun ectional Fa entity is no ville Basin rated Summ	ural, Zoo Ta ax ption Tax nity Tax (Ind cility ot an incorpo Transit Dist nit County, nerally ZIP (	cludes Add orated city trict is loca uses Park	or town ted in City as the
	City	for	Con	mmon Rates				Trans	it and High	nways				Hosp	Arts & Zoo	City/To	wn Opt.	Impacted	d Comm.	Combined
Location	Code	P.S.D.	ST*	LS CO	MT	MA	MF	СТ	HT	HH	AT	CP	SM	RH	CZ	TO	TN	RR	CF	Sales Rate
Bluff	19-004	19-004	4.85% *	1.00% 0.25	%						0.25%							1.10%		7.45%
Monticello	19-009	19-009	4.85% *	1.00% 0.25	%				0.30%		0.25%				0.10%					6.75%
Sanpete County	20-000	20-000	4.85% *	1.00% 0.25	24						0.25%									6.35%
Centerfield	20-000	20-000	4.85% *	1.00% 0.25							0.25%				0.10%					6.45%
Ephraim	20-004		4.85% *	1.00% 0.25					0.30%		0.25%				0.10%					6.75%
	20-008		4.85% *	1.00% 0.25					0.30%		0.25%				0.10%			├		6.75%
Fairview Favotto	20-009		4.85% *	1.00% 0.25					0.30%		0.25%				0.10%					6.35%
Fayette	20-010	20-000	4.85% *	1.00% 0.25							0.25%									6.35%
Fountain Green	20-011								0.30%		0.25%				0.10%					6.35%
Gunnison			4.85% *	1.00% 0.25											0.10%					
Manti	20-020		4.85% *	1.00% 0.25					0.30%		0.25%				0.400/					6.65%
Mayfield	20-021	20-021	4.85% *	1.00% 0.25							0.25%				0.10%					6.45%
Moroni	20-023	20-000	4.85% *	1.00% 0.25							0.25%									6.35%
Mt. Pleasant	20-024		4.85% *	1.00% 0.25					0.30%		0.25%				0.10%					6.75%
Spring City	20-031	20-000	4.85% *	1.00% 0.25							0.25%									6.35%
Sterling	20-032		4.85% *	1.00% 0.25							0.25%									6.35%
Wales	20-033	20-000	4.85% *	1.00% 0.25	%						0.25%									6.35%
Sevier County	21-000	21-000	4.85% *	1.00% 0.25	%						0.25%									6.35%
Annabella	21-001	21-000	4.85% *	1.00% 0.25							0.25%									6.35%
Aurora	21-002		4.85% *	1.00% 0.25							0.25%				0.10%					6.45%
Central Valley	21-007		4.85% *	1.00% 0.25							0.25%				011070					6.35%
Elsinore	21-014		4.85% *	1.00% 0.25							0.25%									6.35%
Glenwood		21-000	4.85% *	1.00% 0.25							0.25%									6.35%
Joseph	21-010		4.85% *	1.00% 0.25							0.25%									6.35%
Koosharem	21-025		4.85% *	1.00% 0.25							0.25%									6.35%
Monroe	21-023	21-000	4.85% *	1.00% 0.25					0.30%		0.25%									6.65%
Redmond	21-033		4.85% *	1.00% 0.25					0.00 /0		0.25%				0.10%					6.45%
Richfield	21-033		4.85% *	1.00% 0.25					0.30%		0.25%				0.10%					6.75%
Salina	21-034	21-034	4.85% *	1.00% 0.25					0.30%		0.25%				0.10%					6.75%
Sigurd		21-035	4.85% *	1.00% 0.25					0.30 /0		0.25%				0.10%					6.35%
									ļ											
Summit County	22-000		4.85% *	1.00% 0.25		0.25%		0.25%			0.25%	0.20%			0.10%					7.15%
Coalville	22-006		4.85% *	1.00% 0.25		0.25%		0.25%			0.25%	0.20%			0.10%					7.15%
Francis	22-013		4.85% *	1.00% 0.25		0.25%		0.25%			0.25%	0.20%			0.10%					7.15%
Henefer	22-017		4.85% *	1.00% 0.25		0.25%		0.25%			0.25%	0.20%			0.10%					7.15%
Kamas	22-022		4.85% *	1.00% 0.25		0.25%		0.25%			0.25%	0.20%			0.10%					7.15%
Oakley	22-029		4.85% *	1.00% 0.25		0.25%		0.25%			0.25%	0.20%			0.10%					7.15%
Park City	(b) 22-030	22-030	4.85% *	1.00% 0.25		0.25%		0.25%			0.25%	0.20%			0.10%			1.60%		9.05%
Military Recreation - Park City	22-300	22-300	4.85% *	1.00% 0.25		0.25%		0.25%			0.25%	0.20%			0.10%			1.10%		8.55%
Snyderville Basin Tr Dist	(b) 22-900	22-900	4.85% *	1.00% 0.25	% 0.30%	0.25%		0.25%			0.25%	0.20%			0.10%					7.45%
Fooele County	23-000	23-000	4.85% *	1.00% 0.25	~			0.25%			0.25%									6.60%
Erda	23-000		4.85% *	1.00% 0.25				0.25%			0.25%							├		6.90%
											0.25%									6.60%
Erda City West	23-020		4.85% *					0.25%												
Grantsville	23-023	23-023	4.85% *	1.00% 0.25				0.25%			0.25%									6.90%
_akepoint	(a) 23-030	23-030	4.85% *	1.00% 0.25				0.25%		L	0.25%							├		6.90%
Stockton	23-046	23-048	4.85% *	1.00% 0.25	%			0.25%			0.25%									6.60%



RH = Rural Hospital Tax CZ = Botanical, Cultural, Zoo Tax TO = Town Option Tax TN = City or Town Option Tax RR = Resort Community Tax (Includes Add'l Resort) CF = Correctional Facility (a) Taxing entity is not an incorporated city or town (b) Snyderville Basin Transit District is located in unincorporated Summit County, uses Park City as the mailing city and is generally ZIP Code 84098.

<sup>\*</sup>See instructions below.

	City	for	Con	nmon Rates					Trane	it and High	wave				Hosp	Arts & Zoo	City/To	own Opt.	Impacted	Comm	Combined
Location	Code	P.S.D.	ST*	LS	, CO	МТ	MA	MF	CT	HT	HH	AT	СР	SM	RH	CZ	TO	TN	RR	CF	Sales Rate
Tooele City	23-048		4.85% *	1.00%	0.25%	0.30%			0.25%			0.25%	<u>.</u>	0		0.10%				01	7.00%
Vernon	23-048	23-000	4.85% *	1.00%	0.25%	0.30 %			0.25%			0.25%				0.1076					6.60%
Wendover	23-052	23-000	4.85% *	1.00%	0.25%				0.25%			0.25%									6.60%
Rush Vallev	23-052	23-065	4.85% *	1.00%	0.25%				0.25%			0.25%									6.60%
Lincoln	(a) 23-065	23-000	4.85% *	1.00%	0.25%	0.30%			0.25%			0.25%									6.90%
Stansbury Park	(a) 23-066		4.85% *	1.00%	0.25%	0.30%			0.25%			0.25%									6.90%
Uintah County	24-000	24-000	4.85% *	1.00%	0.25%							0.25%				0.10%					6.45%
Naples	24-014	24-014	4.85% *	1.00%	0.25%					0.30%		0.25%				0.10%		0.20%			6.95%
Vernal	24-024	24-024	4.85% *	1.00%	0.25%					0.30%		0.25%				0.10%		0.20%			6.95%
Ballard	24-028	24-000	4.85% *	1.00%	0.25%							0.25%				0.10%					6.45%
Utah County	25-000	25-000	4.85% *	1.00%	0.25%	0.25%		0.30%			0.25%	0.25%									7.15%
Alpine	25-001	25-000	4.85% *	1.00%	0.25%	0.25%		0.30%			0.25%	0.25%									7.15%
American Fork	25-002	25-002	4.85% *	1.00%	0.25%	0.25%		0.30%			0.25%	0.25%				0.10%					7.25%
Bluffdale South	25-010	26-000	4.85% *	1.00%	0.25%	0.25%		0.30%			0.25%	0.25%									7.15%
Cedar Fort	25-019	25-000	4.85% *	1.00%	0.25%	0.25%		0.30%			0.25%	0.25%									7.15%
Draper City South	25-029	25-000	4.85% *	1.00%	0.25%	0.25%		0.30%			0.25%	0.25%									7.15%
Eagle Mountain	25-030	25-000	4.85% *	1.00%	0.25%	0.25%		0.30%			0.25%	0.25%									7.15%
Fairfield	25-035	25-000	4.85% *	1.00%	0.25%	0.25%		0.30%			0.25%	0.25%									7.15%
Genola	25-038	25-000	4.85% *	1.00%	0.25%	0.25%		0.30%			0.25%	0.25%									7.15%
Goshen	25-043	25-000	4.85% *	1.00%	0.25%	0.25%		0.30%			0.25%	0.25%									7.15%
Lehi	25-066	25-000	4.85% *	1.00%	0.25%	0.25%		0.30%			0.25%	0.25%				0.10%					7.25%
Lindon	25-070	25-066	4.85% *	1.00%	0.25%	0.25%		0.30%			0.25%	0.25%				0.10%					7.25%
Mapleton	25-073	25-070	4.85% *	1.00%	0.25%	0.25%		0.30%			0.25%	0.25%									7.15%
Orem	25-083	25-000	4.85% *	1.00%	0.25%	0.25%		0.30%			0.25%	0.25%				0.10%					7.25%
Payson	25-085	25-083	4.85% *	1.00%	0.25%	0.25%		0.30%			0.25%	0.25%				0.10%					7.25%
Pleasant Grove	25-088	25-085	4.85% *	1.00%	0.25%	0.25%		0.30%			0.25%	0.25%				0.10%					7.25%
Provo	25-090	25-088	4.85% *	1.00%	0.25%	0.25%		0.30%			0.25%	0.25%				0.10%					7.25%
Salem	25-096	25-090	4.85% *	1.00%	0.25%	0.25%		0.30%			0.25%	0.25%									7.15%
Santaquin	25-097	25-000	4.85% *	1.00%	0.25%	0.25%		0.30%			0.25%	0.25%				0.10%					7.25%
Saratoga Springs	25-098	25-097	4.85% *	1.00%	0.25%	0.25%		0.30%			0.25%	0.25%									7.15%
Highland	25-099	25-000	4.85% *	1.00%	0.25%	0.25%		0.30%			0.25%	0.25%				0.10%					7.25%
Spanish Fork	25-103		4.85% *	1.00%	0.25%	0.25%		0.30%			0.25%	0.25%				0.10%					7.25%
Springville	25-106	25-103	4.85% *	1.00%	0.25%	0.25%		0.30%			0.25%	0.25%				0.10%					7.25%
Vineyard	25-117	25-106	4.85% *	1.00%	0.25%	0.25%		0.30%			0.25%	0.25%				0.10%					7.25%
Cedar Hills	25-123	25-117	4.85% *	1.00%	0.25%	0.25%		0.30%			0.25%	0.25%				0.10%					7.25%
Elk Ridge	25-124	25-123	4.85% *	1.00%	0.25%	0.25%		0.30%			0.25%	0.25%									7.15%
Woodland Hills	25-125	25-000	4.85% *	1.00%	0.25%	0.25%		0.30%			0.25%	0.25%									7.15%
Utah Data Center Utah Co	(a) 25-300	25-000	4.85% *	1.00%	0.25%	0.25%		0.30%			0.25%	0.25%									7.15%
Wasatch County	26-000	26-000	4.85% *	1.00%	0.25%				0.25%												6.35%
Charleston	26-003		4.85% *	1.00%	0.25%				0.25%												6.35%
Daniel	26-005		4.85% *	1.00%	0.25%				0.25%												6.35%
Heber	26-008	26-008	4.85% *	1.00%	0.25%				0.25%	0.30%											6.65%
Independence	26-009	26-009	4.85% *	1.00%	0.25%				0.25%										1.10%		7.45%
Interlaken	26-010	26-011	4.85% *	1.00%	0.25%				0.25%												6.35%



ST = State Sales & Use Tax LS = Local Sales & Use Tax CO = County Option Sales Tax MT = Mass Transit Tax MA = Add'l Mass Transit Tax MF = Mass tran Fixed Guideway CT = County Option Transportation HT = Highways Tax HH = County Airport, Highway, Public Transit AT = Transportation Infrastructure CP = County Public Transit SM = Supplemental State Sales & Use RH = Rural Hospital Tax CZ = Botanical, Cultural, Zoo Tax TO = Town Option Tax TN = City or Town Option Tax RR = Resort Community Tax (Includes Add'l Resort) CF = Correctional Facility (a) Taxing entity is not an incorporated city or town (b) Snyderville Basin Transit District is located in unincorporated Summit County, uses Park City as the mailing city and is generally ZIP Code 84098.

<sup>\*</sup>See instructions below.

	Cnty/	Code																			
	City	for		nmon Rate					Trans	it and High	nways				Hosp	Arts & Zoo	City/To	wn Opt.	Impacted	d Comm.	Combined
Location	Code	P.S.D.	ST*	LS	CO	MT	MA	MF	СТ	HT	HH	AT	СР	SM	RH	CZ	то	TN	RR	CF	Sales Rate
Midway	26-011	26-011	4.85% *	1.00%	0.25%				0.25%	0.30%									1.10%		7.75%
Park City East	26-013		4.85% *	1.00%	0.25%	0.30%			0.25%										1.60%		8.25%
Wallsburg	26-014		4.85% *	1.00%	0.25%				0.25%												6.35%
Hideout	26-020	26-000	4.85% *	1.00%	0.25%				0.25%												6.35%
Military Recreation - Wasatch	(a) 26-300		4.85% *	1.00%	0.25%				0.25%										1.10%		7.45%
Military Recreation - Hideout	(a) 26-301	26-301	4.85% *	1.00%	0.25%				0.25%										1.10%		7.45%
Military Recreation - MWR Hotel	(a) 26-302	26-302	4.85% *	1.00%	0.25%				0.25%										1.10%		7.45%
Military Recreation - GAEC PID	(a) 26-303	26-303	4.85% *	1.00%	0.25%				0.25%										1.10%		7.45%
Washington County	27-000	27-000	4.85% *	1.00%	0.25%							0.25%				0.10%					6.45%
Apple Valley	27-002	27-000	4.85% *	1.00%	0.25%							0.25%				0.10%					6.45%
Enterprise	27-005	27-000	4.85% *	1.00%	0.25%							0.25%				0.10%					6.45%
Hurricane	27-008	27-008	4.85% *	1.00%	0.25%					0.30%		0.25%				0.10%					6.75%
lvins	27-010	27-010	4.85% *	1.00%	0.25%					0.30%		0.25%				0.10%					6.75%
La Verkin	27-011	27-011	4.85% *	1.00%	0.25%					0.30%		0.25%				0.10%					6.75%
Leeds	27-012	27-000	4.85% *	1.00%	0.25%							0.25%				0.10%					6.45%
New Harmony	27-015	27-000	4.85% *	1.00%	0.25%							0.25%				0.10%					6.45%
Rockville	27-019	27-000	4.85% *	1.00%	0.25%							0.25%				0.10%					6.45%
St George	27-020	27-020	4.85% *	1.00%	0.25%					0.30%		0.25%				0.10%					6.75%
Santa Clara	27-021	27-021	4.85% *	1.00%	0.25%					0.30%		0.25%				0.10%					6.75%
Springdale	27-023	27-023	4.85% *	1.00%	0.25%							0.25%				0.10%			1.60%		8.05%
Toquerville	27-024	27-000	4.85% *	1.00%	0.25%							0.25%				0.10%					6.45%
Virgin	27-026	27-026	4.85% *	1.00%	0.25%							0.25%				0.10%			1.00%		7.45%
Washington City	27-027	27-027	4.85% *	1.00%	0.25%					0.30%		0.25%				0.10%					6.75%
Hildale	27-035	27-000	4.85% *	1.00%	0.25%							0.25%				0.10%					6.45%
Wayne County	28-000	28-000	4.85% *	1.00%	0.25%																6.10%
Bicknell	28-001	28-000	4.85% *	1.00%	0.25%																6.10%
Hanksville	28-005		4.85% *	1.00%	0.25%																6.10%
Loa	28-007	28-000	4.85% *	1.00%	0.25%																6.10%
Lyman	28-008	28-000	4.85% *	1.00%	0.25%																6.10%
Torrey	28-010		4.85% *	1.00%	0.25%																6.10%
Weber County	29-000	29-000	4.85% *	1.00%	0.25%	0.25%	0.25%		0.25%			0.25%		0.05%		0.10%					7.25%
Farr West	29-012		4.85% *	1.00%	0.25%	0.25%	0.25%		0.25%			0.25%		0.05%		0.10%					7.25%
Harrisville	29-016		4.85% *	1.00%	0.25%	0.25%	0.25%		0.25%			0.25%		0.05%		0.10%					7.25%
Hooper	29-018		4.85% *	1.00%	0.25%	0.25%	0.25%		0.25%			0.25%		0.05%		0.10%		<u> </u>			7.25%
Huntsville	29-019	29-000	4.85% *	1.00%	0.25%	0.25%	0.25%		0.25%			0.25%		0.05%		0.10%					7.25%
Marriott-Slaterville	29-022	29-000	4.85% *	1.00%	0.25%	0.25%	0.25%		0.25%			0.25%		0.05%		0.10%					7.25%
North Ogden	29-026		4.85% *	1.00%	0.25%	0.25%	0.25%		0.25%			0.25%		0.05%		0.10%		<u> </u>			7.25%
Ogden	29-027	29-000	4.85% *	1.00%	0.25%	0.25%	0.25%		0.25%			0.25%		0.05%		0.10%		<u> </u>			7.25%
Plain City	29-030		4.85% *	1.00%	0.25%	0.25%	0.25%		0.25%			0.25%		0.05%		0.10%					7.25%
Pleasant View	29-031	29-000	4.85% *	1.00%	0.25%	0.25%	0.25%		0.25%			0.25%		0.05%		0.10%		<u> </u>			7.25%
Riverdale	29-036		4.85% *	1.00%	0.25%	0.25%	0.25%		0.25%			0.25%		0.05%		0.10%		0.20%			7.45%
Roy	29-037	29-000	4.85% *	1.00%	0.25%	0.25%	0.25%		0.25%			0.25%		0.05%		0.10%		0.2070			7.25%
South Ogden	29-040	29-000	4.85% *	1.00%	0.25%	0.25%	0.25%		0.25%			0.25%		0.05%		0.10%		<u> </u>			7.25%
Uintah	29-043		4.85% *	1.00%	0.25%	0.25%	0.25%		0.25%			0.25%		0.05%		0.10%		1			7.25%



# COMBINED SALES AND USE TAX RATES Tax Rates Subject to Streamline Sales Tax Rules OTHER TAXES APPLY TO CERTAIN TRANSACTIONS

UTAH CODE TITLE 59, CHAPTER 12 - SALES & USE TAX ACT

#### Rates In effect as of January 1, 2023

### Please see instructions below

ST = State Sales & Use Tax LS = Local Sales & Use Tax CO = County Option Sales Tax MT = Mass Transit Tax MA = Add'l Mass Transit Tax MF = Mass tran Fixed Guideway CT = County Option Transportation HT = Highways Tax HH = County Airport, Highway, Public Transit AT = Transportation Infrastructure CP = County Public Transit SM = Supplemental State Sales & Use RH = Rural Hospital Tax CZ = Botanical, Cultural, Zoo Tax TO = Town Option Tax TN = City or Town Option Tax RR = Resort Community Tax (Includes Add'l Resort) CF = Correctional Facility (a) Taxing entity is not an incorporated city or town (b) Snyderville Basin Transit District is located in unincorporated Summit County, uses Park City as the mailing city and is generally ZIP Code 84098.

\*See instructions below.

	Cnty/	Code																			
	City	for	Com	mon Rates	5				Transi	t and Higl	nways				Hosp	Arts & Zoo	City/To	wn Opt.	Impacted	I Comm.	Combined
Location	Code	P.S.D.	ST*	LS	CO	MT	MA	MF	СТ	HT	HH	AT	СР	SM	RH	CZ	TO	TN	RR	CF	Sales Rate
Washington Terrace	29-049	29-000	4.85% *	1.00%	0.25%	0.25%	0.25%		0.25%			0.25%		0.05%		0.10%					7.25%
West Haven	29-051	29-000	4.85% *	1.00%	0.25%	0.25%	0.25%		0.25%			0.25%		0.05%		0.10%					7.25%
Falcon Hill Riverdale	(a) 29-300	29-300	4.85% *	1.00%	0.25%	0.25%	0.25%		0.25%			0.25%		0.05%		0.10%		0.20%			7.45%
Falcon Hill Roy	(a) 29-301	29-000	4.85% *	1.00%	0.25%	0.25%	0.25%		0.25%			0.25%		0.05%		0.10%					7.25%

#### **COMMENTS:**

#### Changes to combined sales and use tax rates with an effective date of 01/01/2023

	County City			Tax
Location	Code	<u>Rate</u>	Rate	Type
SLC Convention Hotel	18-601			Newly created taxing entity
Military Recreation - MWR Hotel	26-302			Newly created Military Installation Development Authority facility
Military Recreation - GAEC PID	26-303			Newly created Military Installation Development Authority facility